

Drawing Name: Port of Lewiston DRAWN BY: Ron Glessner 03-14-18								_		Port of Lewiston	State:ID County:Nez Pe City:Lewiston
		1534 3RD AVE N.					REV.			Dave Doeringsfeld 208-743-5531	Section:
	SIZE	FSCMNO			REV	REV.	DESCRIPTION	DATE	BY	Outside Plant Maintenance, llc	Township: Range:
	SCALE SHEET Cover			REV.	DESCRIPTION	DATE	DATE BY	Ron Glessner208-661-5648	Legal:		

PROJECT IS LOCATED AT 1534 3RD AVE N. IN LEWISTON ID.



Perce

GENERAL CONSTRUCTION NOTES

CONTRACTOR IS RESPONSIBLE FOR ALL PERMITS EXCEPT STATE HWY., COUNTY ROAD, RAILROAD OR WATER CROSSINGS.

RESTORATION OF ALL RIGHT OF WAY GROUND WILL BE RESTORED TO ORIGINAL CONDITION OR BETTER.

CONTRACTOR WILL COORDINATE WITH OSP MANAGER 24 HRS. PRIOR TO BEGINNING CONSTRUCTION.

OSP MANAGER WILL CONTACT BUILDING OWNER/TENANT 24 HRS. PRIOR TO BEGINNING CONSTRUCTION TO COORDINATE ACCESS TO BUILDINGS.

CONTRACTOR IS RESPONSIBLE FOR CALLING LOCATES AND IS RESPONSIBLE FOR REPAIR AND RESTORATION OF DAMAGED UTILITIES.

FOLLOW ALL NESC CONSTRUCTION GUIDELINES.

CONTRACTOR WILL HAVE ON SITE THE APPROVED DRAWINGS FROM THE UTILITY AND OR STATE,COUNTY,CITY,RAILROAD.

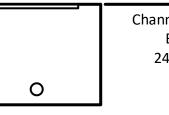
CONTRACTOR WILL PROVIDE CONDUIT , HAND HOLES , ANCHORS, AERIAL HARDWARE , LOCATE WIRE

PORT OF LEWISTON (POL) WILL PROVIDE , FIBER OPTIC CABLE , AERIAL MARKERS , AND LINE ROUTE MARKERS.

		SS
8' Min. s	eparation F/O Detail	

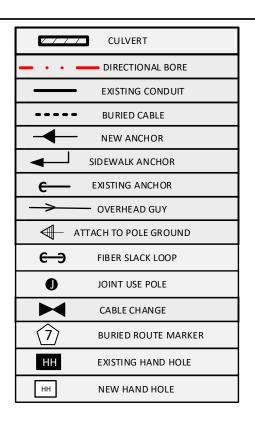
Vault/ Hand Hole Detail

Place top of vault lid level with Grade



Seal around conduit penetrations

D	Prawing Name:Port of Lewiston	Drawn By:Ron Glessner 03-14-18									Contact Information	State:ID. County:Nez
							REV.	DESCRIPTION	DATE	BY	Port of Lewiston	City: Lewisto
		1534 3 RD AVE N.					REV.	DESCRIPTION	DATE	ΒΥ	/08-//3-5531	Section:
		SIZE	FSCMNO		DWG NO	REV	REV.	DESCRIPTION	DATE	ΒΥ	Outside Plant Maintenance, llc	Township: Range:
		SCALE No scale S		SHEET 2		REV.	DESCRIPTION	DATE	BY	Ron Glessner 208-661-5648 Legal:	Legal:	

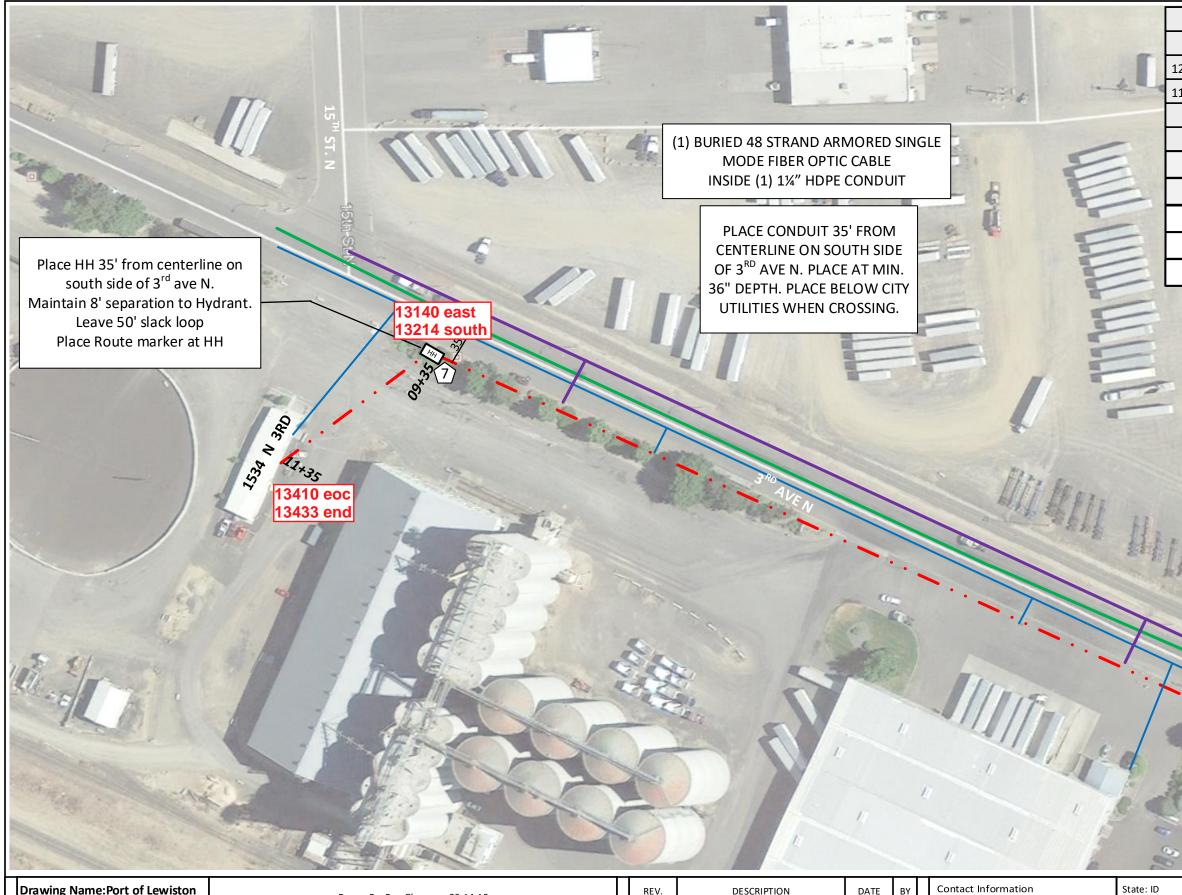




Channel fiberglass vault Bulk 424F072 24"X36"X28" Tall Tier 22 Lid

> Perce on






	Drawing Name:Port of Lewiston Drawn By: Ron Glessner 03-14-18						REV.	DESCRIPTION	DESCRIPTION DATE DESCRIPTION DATE	BY BY		State: ID County:Nez P City:Lewiston	
						Ŀ	REV.	DESCRIPTION					
			1534 3 rd AVE N.					REV.	DESCRIPTION	DATE	BY	Dave Doeringsfeld 208-743-5531	Section: Township: Range:
		SIZE FSCMINO DWG NO REV		REV		REV.	DESCRIPTION	DATE	BY	Outside Plant Maintenance, llc			
		SCALE		SHEET 3				REV.	DESCRIPTION	DATE B	BY	Ron Glessner208-661-5648	Legal:

F	IBER CONSTRUCTION	CULVERT
0'	AERIAL 48 STRAND F.O.CABLE	DIRECTIONAL BORE
1235'	Buried 48 STRAND F.O.CABLE	AERIAL CABLE
1135'	1¼" HDPE CONDUIT	BURIED CABLE
0'	3" SCHEDULE 40 RISER	New ANCHOR
0	NEW ANCHOR	SIDEWALK ANCHOR
0	AERIAL MARKER	E EXISTING ANCHOR
1	BURIED MARKER	OVERHEAD GUY
0	PUPI ARM	ATTACH TO POLE GROUND
0	EXTENSION ARM	C
1	NEW HAND HOLE	JOINT USE POLE
		CABLE CHANGE
		BURIED ROUTE MARKER
		HH EXISTING HAND HOLE
		HH NEW HAND HOLE
	Market Ma	IB "FIN LEAVE 50' SLACK IN HH
Perce on		





	Drawing Name:Port of Lewiston Drawn By: Ron Glessner 03-14-18					REV.	DESCRIPTION	DATE	BY		State: ID County:Nez P
						REV.	DESCRIPTION	DATE	BY		City:Lewiston
	1534 3 RD AVE N					REV.	DESCRIPTION	DATE	BY	Dave Doeringsfeld 208-743-5531	Section:
		SIZE	FSCMNO	NO DWG NO REV		REV.	DESCRIPTION	DATE	BY	Outside Plant Maintenance, llc	Township: Range:
		SCALE SHEET 4		SHEET 4		REV.	DESCRIPTION	DATE	BY	Ron Glessner208-661-5648	Legal:



Perce

