

CONTACT RYAN HARRIS / NORCO 208-743-8384 FOR BUILDING ENTRY

PROJECT IS LOCATED AT 863 MAIN STREET IN LEWISTON. AT THE INTERSECTION OF 9<sup>TH</sup> AND MAIN STREET.

	Drawing Name: Port of Lewiston	Fielded by Ron Glessner 02-07-18							Revised	03-14-18	RG	Contact Information	State:ID County:Nez Perce
			863 MAIN STREET									Port of Lewiston Dave Doeringsfeld 208-743-5531	
		SIZE	FSCMNO		REV. DESCRIPTION		DESCRIPTION	DATE	BY	Outside Plant Maintenance,llc Ron Glessner208-661-5648	Township: Range:		
L		SCALE			SHEET 1 Cover			REV.	DESCRIPTION	DATE	BY	KUII GIESSIIEI 208-001-5048	Legal:



Perce

## GENERAL CONSTRUCTION NOTES

CONTRACTOR IS RESPONSIBLE FOR ALL PERMITS EXCEPT STATE HWY., COUNTY ROAD, RAILROAD OR WATER CROSSINGS.

RESTORATION OF ALL RIGHT OF WAY GROUND WILL BE RESTORED TO ORIGINAL CONDITION OR BETTER.

CONTRACTOR WILL COORDINATE WITH OSP MANAGER 24 HRS. PRIOR TO BEGINNING CONSTRUCTION.

OSP MANAGER WILL CONTACT BUILDING OWNER/TENANT 24 HRS. PRIOR TO BEGINNING CONSTRUCTION TO COORDINATE ACCESS TO BUILDINGS.

CONTRACTOR IS RESPONSIBLE FOR CALLING LOCATES AND IS RESPONSIBLE FOR REPAIR AND RESTORATION OF DAMAGED UTILITIES.

FOLLOW ALL NESC CONSTRUCTION GUIDELINES.

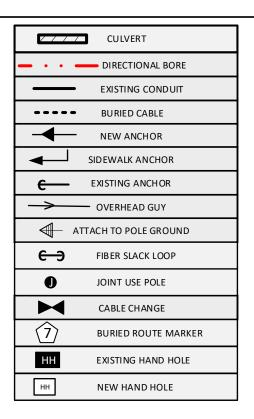
CONTRACTOR WILL HAVE ON SITE THE APPROVED DRAWINGS FROM THE UTILITY AND OR STATE,COUNTY,CITY,RAILROAD.

CONTRACTOR WILL PROVIDE CONDUIT, HAND HOLES, ANCHORS, AERIAL HARDWARE, LOCATE WIRE

PORT OF LEWISTON (POL) WILL PROVIDE , FIBER OPTIC CABLE , AERIAL MARKERS , AND LINE ROUTE MARKERS.

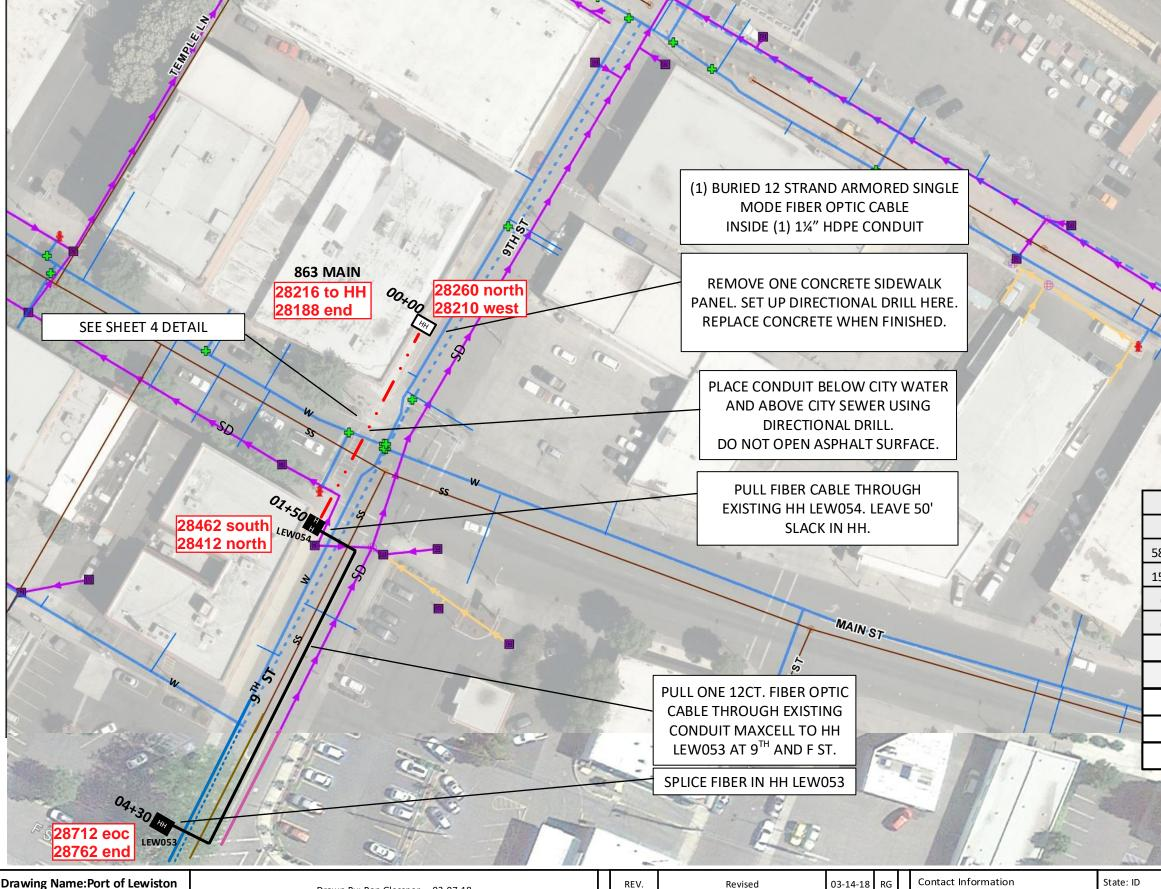
-WL-	<del>SD</del>	<del></del>
8' Min. s	eparation F/O Detail	

Dr	awing Name:Port of Lewiston	Drawn By:Ron Glessner 02-07-18						Revised	03-14-1	RG	Contact Information	State:ID. County:Ne
						REV. DESCRIPTION	DATE	BY	Port of Lewiston	City: Lewis		
		863 MAIN STREET						DESCRIPTION	DATE	BY	Dave Doeringsfeld 208-743-5531	Section:
		SIZE FSCM NO DWG NO			REV	REV.	DESCRIPTION	DATE	BY	Outside Plant Maintenance, llc	Township Range:	
		SCALE	No scale		SHEET 2		REV.	DESCRIPTION	DATE	BY	Ron Glessner208-661-5648	Legal:









Drawing Name:Port of Lewiston	Drawn By: Ron Glessner 02-07-18				REV.	Revised	03-14-18	RG	Contact Information		
						REV.	DESCRIPTION	DATE	BY	Port of Lewiston	
863			3 MAIN STREET		REV.	DESCRIPTION	DESCRIPTION DATE E	BY	Dave Doeringsfeld 208-743-5531		
SIZE FSCM NO			DWG NO REV		REV.	REV. DESCRIPTION	DATE	BY	Outside Plant Maintenance, llc		
SCALE			SHEET 3		REV.	DESCRIPTION	DATE	BY	Ron Glessner208-661-5648		

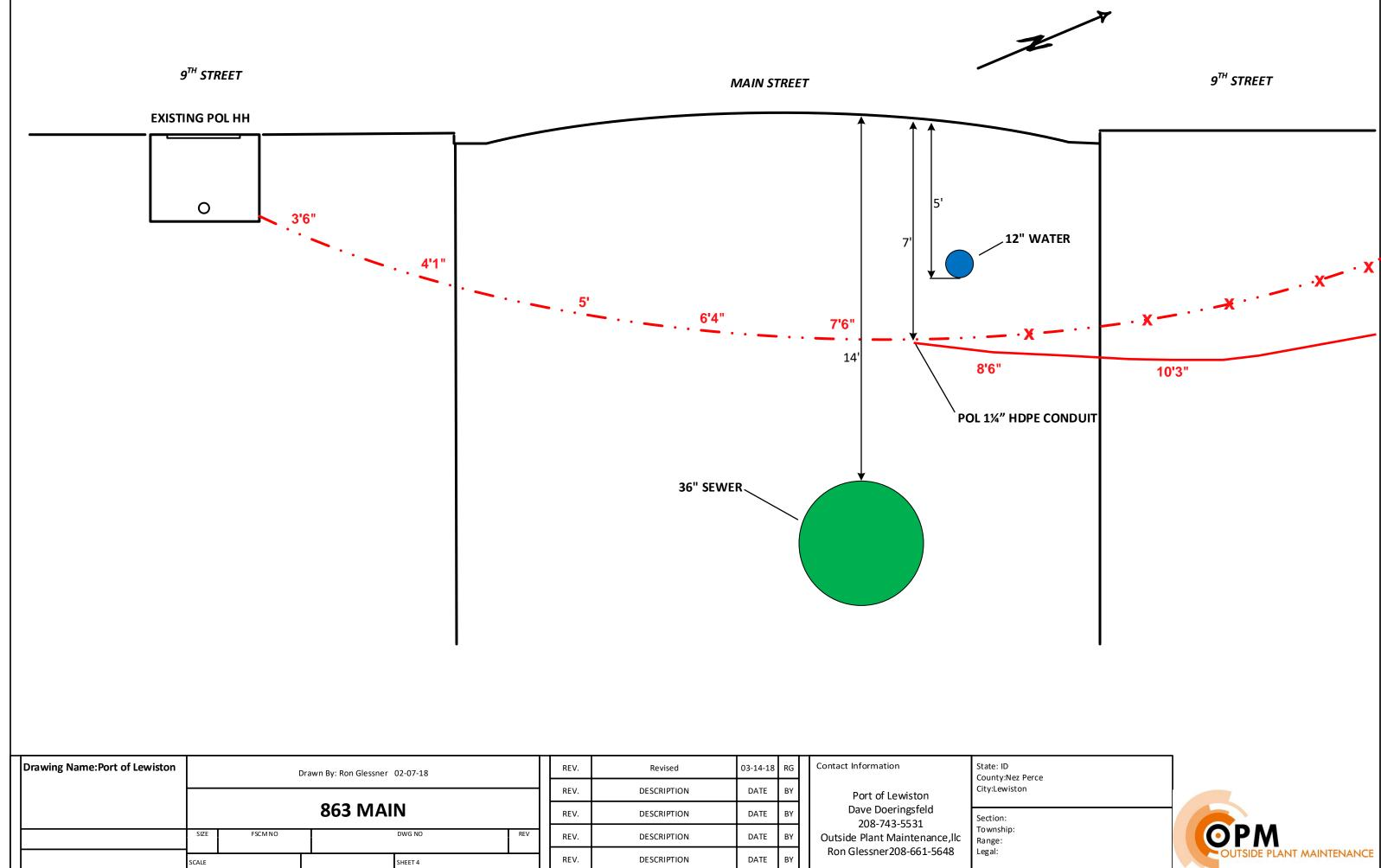
County:Nez Perce City:Lewiston

Section: Township: Range:

Legal:

os l		
	IBER CONSTRUCTION	CULVERT
0'	AERIAL 12 STRAND F.O.CABLE	· — · · — DIRECTIONAL BORE
80'	Buried 12 STRAND F.O.CABLE	EXISTING CONDUIT
.50'	1¼" HDPE CONDUIT	BURIED CABLE
0	3" SCHEDULE 40 RISER	NEW ANCHOR
0	NEW ANCHOR	SIDEWALK ANCHOR
0	AERIAL MARKER	C EXISTING ANCHOR
0	BURIED MARKER	OVERHEAD GUY
0	PUPI ARM	ATTACH TO POLE GROUND
0	EXTENSION ARM	C - C FIBER SLACK LOOP
1	NEW HAND HOLE	JOINT USE POLE
-		CABLE CHANGE
24	get	buried route marker
- A	1.	HH EXISTING HAND HOLE
-		HH NEW HAND HOLE





Drawing Name:Port of Lewiston	g Name:Port of Lewiston Drawn By: Ron Glessner 02-07-18								03-14-18	RG	Contact Information	State: ID County:Nez Per
						R	REV.	DESCRIPTION	DATE	BY	Port of Lewiston	City:Lewiston
	863 MAIN					R	REV.	DESCRIPTION	DATE	BY	Dave Doeringsfeld 208-743-5531	Section:
	SIZE	FSCMNO	DWG NO REV		REV	R	REV.	DESCRIPTION	DATE	BY	Outside Plant Maintenance, llc	Township: Range:
	SCALE			SHEET 4		R	REV.	DESCRIPTION	DATE	ΒΥ	Ron Glessner208-661-5648	Legal: