

						REV.	DESCRIPTION	DATE	вү		County: City:Lew
						NLV.	DESCRIPTION	DAIL	ы	Port of Lewiston	
		VILLAC	<b>SE CENTER</b>	CINEMAS		REV.	DESCRIPTION	DATE	BY	Dave Doeringsfeld 208-743-5531	Section:
	SIZE	FSC M NO		DWG NO	REV	REV.	DESCRIPTION	DATE	BY	Outside Plant Maintenance, llc	Townshi Range:
	SCALE			SHEET 1		REV.	DESCRIPTION	DATE	BY	Ron Glessner208-661-5648	Legal:

CONTRACTOR IS RESPONSIBLE FOR ALL PERMITS EXCEPT STATE HWY., COUNTY ROAD, RAILROAD
OR WATER CROSSINGS.

RESTORATION OF ALL RIGHT OF WAY GROUND WILL BE RESTORED TO ORIGINAL CONDITION OR BETTER.

## CONTRACTOR WILL COORDINATE WITH OSP MANAGER 24 HRS. PRIOR TO BEGINNING CONSTRUCTION. CALL OSP MANAGER WHEN CONSTRUCTION IS COMPLETED. RON 208-661-5648

OSP MANAGER WILL CONTACT BUILDING OWNER/TENANT 24 HRS. PRIOR TO BEGINNING CONSTRUCTION TO COORDINATE ACCESS TO BUILDINGS.

CONTRACTOR IS RESPONSIBLE FOR CALLING LOCATES AND IS RESPONSIBLE FOR REPAIR AND RESTORATION OF DAMAGED UTILITIES.

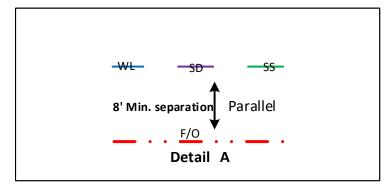
FOLLOW ALL NESC CONSTRUCTION GUIDELINES.

**GENERAL CONSTRUCTION NOTES** 

CONTRACTOR WILL HAVE ON SITE THE APPROVED DRAWINGS FROM THE UTILITY AND OR STATE, COUNTY, CITY, RAILROAD.

CONTRACTOR WILL PROVIDE CONDUIT, HAND HOLES, ANCHORS, AERIAL HARDWARE, LOCATE WIRE

PORT OF LEWISTON (POL) WILL PROVIDE , FIBER OPTIC CABLE , AERIAL MARKERS, AND LINE ROUTE MARKERS.



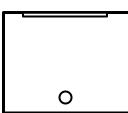
Drawing Name:Port of Lewiston	Drawn By:Ron Glessner 06-26-18		5-18							State:ID. County:Nez Pe	
							DESCRIPTION	DATE	BY		City: Lewiston
		VILLAG	E CENTER CI	NEMAS		REV.	DESCRIPTION	DATE	BY	Dave Doeringsfeld 208-743-5531	Section:
	SIZE	FSC M NO	DWG I	NO	REV	REV.	DESCRIPTION	DATE	BY	Outside Plant Maintenance, llc	Township: Range:
	SCALE	No scale	SHEET	2		REV.	DESCRIPTION	DATE	BY	Ron Glessner208-661-5648	Legal:

FIBER CONSTRUCTION							
0'	AERIAL 48 STRAND F.O.CABLE						
1430'	Buried 48 STRAND F.O.CABLE						
628'	1¼" HDPE CONDUIT						
0'	3" SCHEDULE 40 RISER						
0	NEW ANCHOR						
0	AERIAL MARKER						
4	BURIED MARKER						
0	PUPI ARM						
0	EXTENSION ARM						
2	NEW HAND HOLE						

CULVERT
- • • DIRECTIONAL BORE
EXISTING CONDUIT
BURIED CABLE
NEW ANCHOR
SIDEWALK ANCHOR
E EXISTING ANCHOR
> OVERHEAD GUY
ATTACH TO POLE GROUND
C
JOINT USE POLE
CABLE CHANGE
(7) BURIED ROUTE MARKER
HH EXISTING HAND HOLE
HH NEW HAND HOLE

Vault/ Hand Hole Detail

Place top of vault lid level with Grade

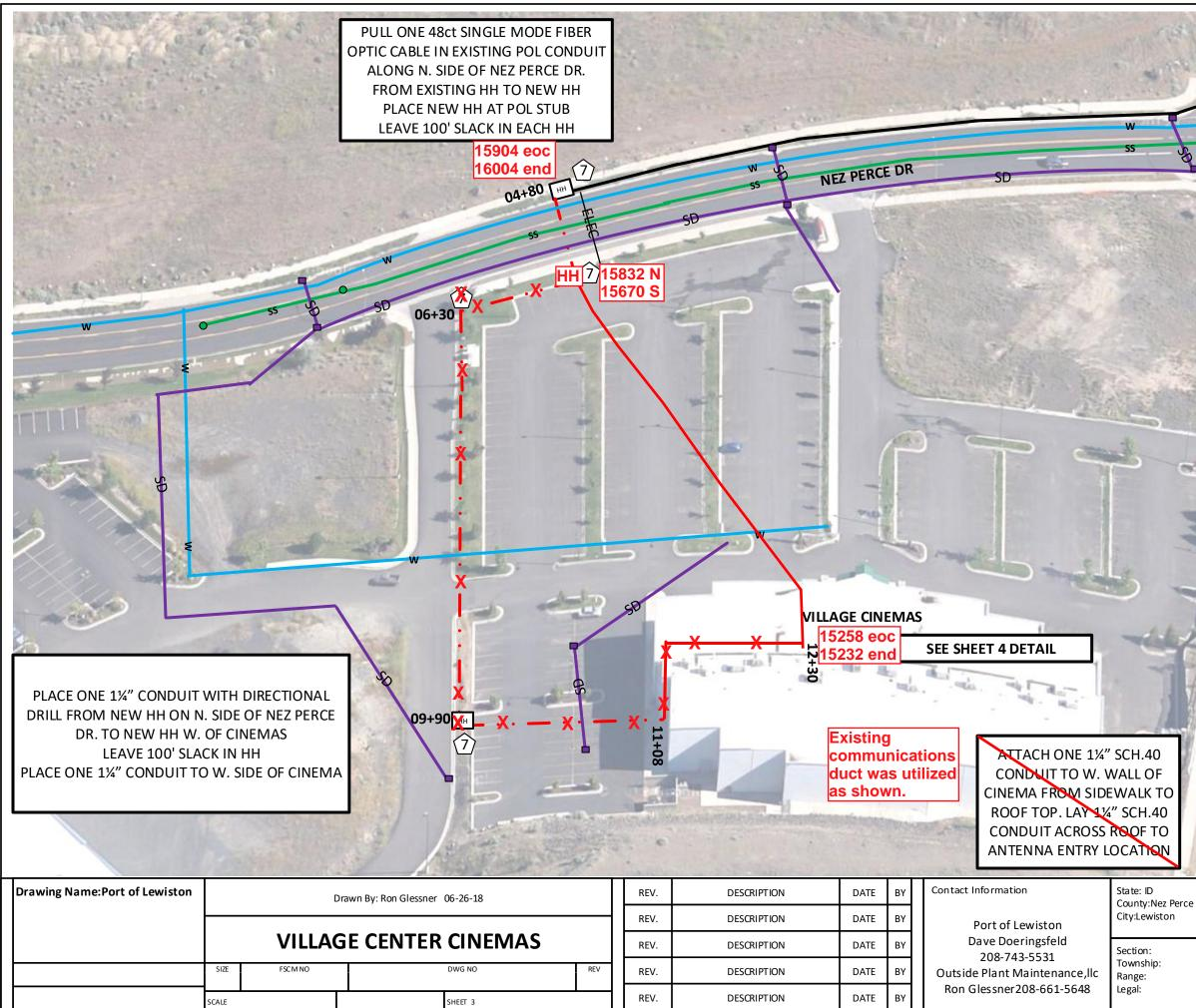


Seal around conduit penetrations

Channel fiberglass vault Bulk 424F072 30"X48"X36" Tall Tier 22 Lid

Nez Perce

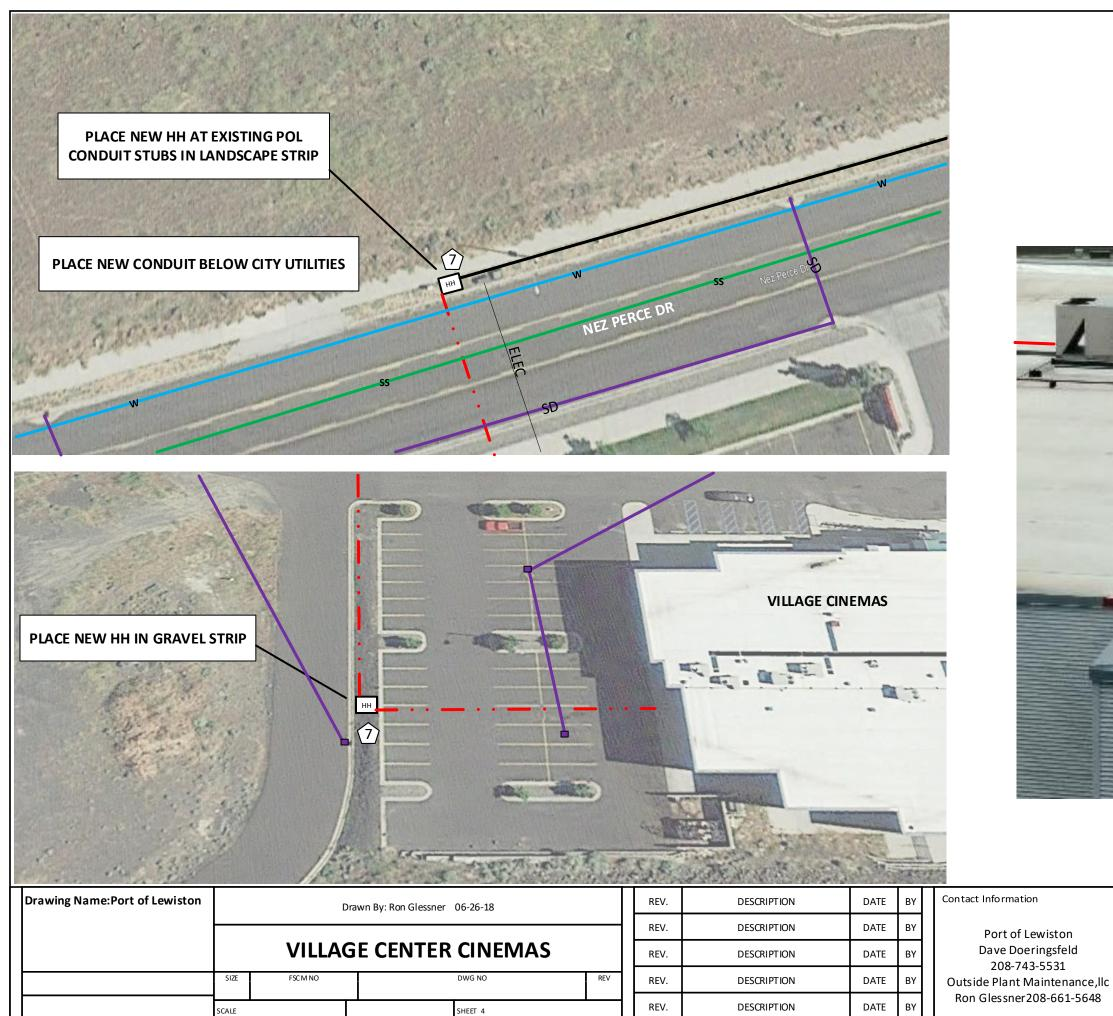




90	×00 00	P 1
	<b>~</b>	D
e		a provide the second
	4 \75	J. Joseph St. St. A.
	-	
		North Contraction
1.31	JUNIPER DR	
1 the	ERD	
52.0	R	THE THE PARTY
		123
		AT ALL ST
2		
-10- 1	1-1-1	CULVERT
38.1		- • • DIRECTIONAL BORE
		EXISTING POL CONDUIT
-511		BURIED CABLE
		NEW ANCHOR
		SIDEWALKANCHOR
		E EXISTING ANCHOR
71 1		> OVERHEAD GUY
		ATTACH TO POLE GROUND
		€ → FIBER SLACK LOOP
		JOINT USE POLE
	TI AR	CABLE CHANGE
		buried route marker
	1 200	HH EXISTING HAND HOLE
-	14	
-		HH NEW HAND HOLE







State: ID County:Nez Perce City:Lewiston

Section: Township: Range: Legal:

